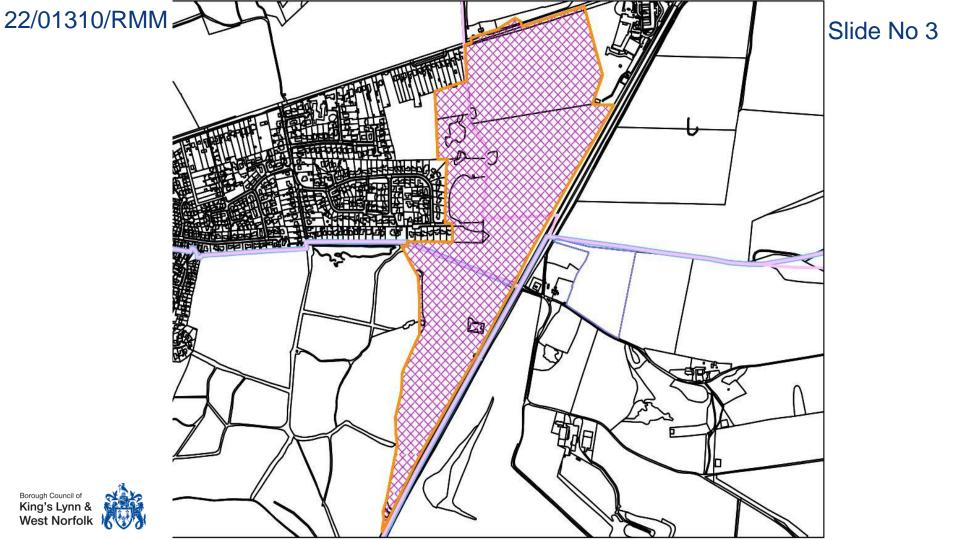
Planning Committee 6 November







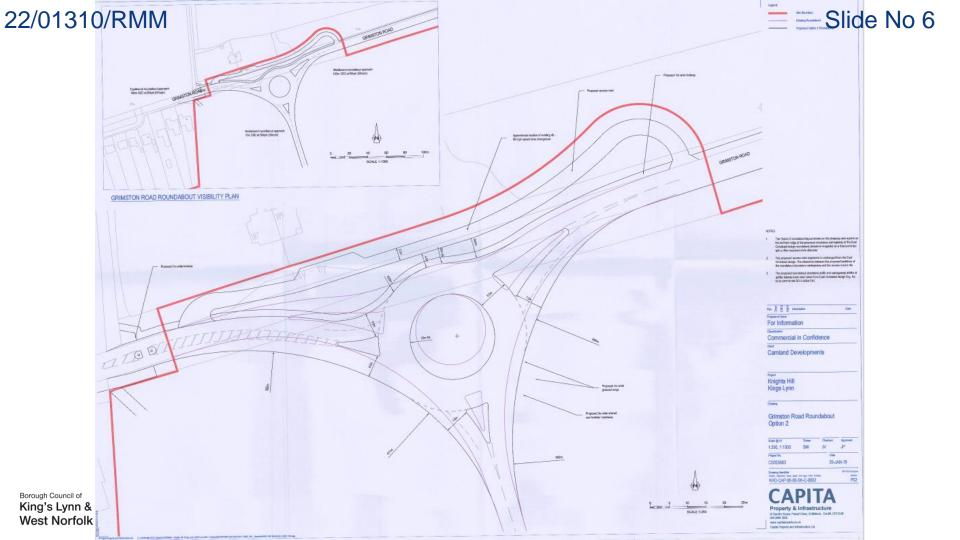


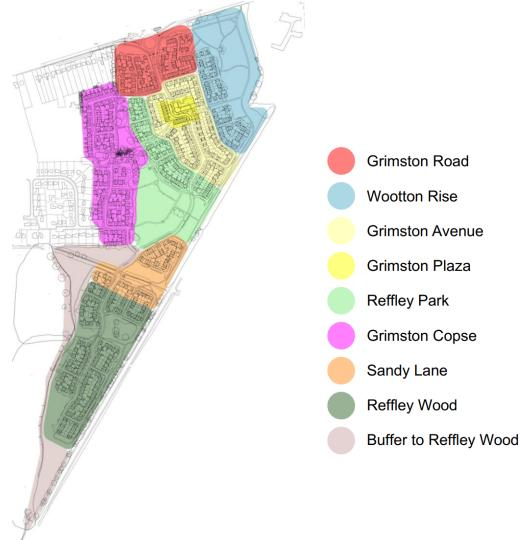
Borough Council of King's Lynn & West Norfolk



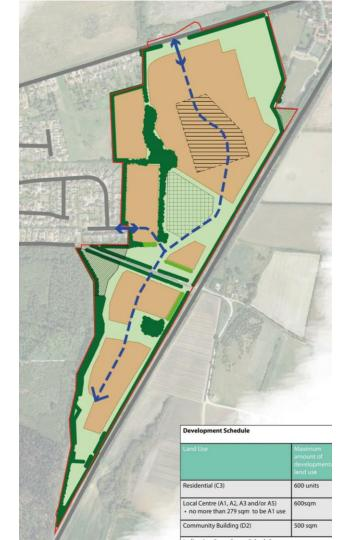










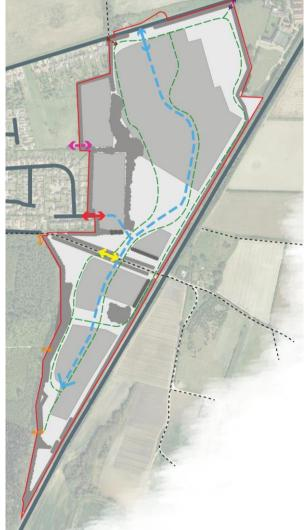







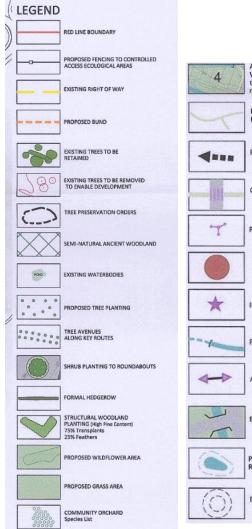


Borough Council of King's Lynn & West Norfolk

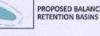






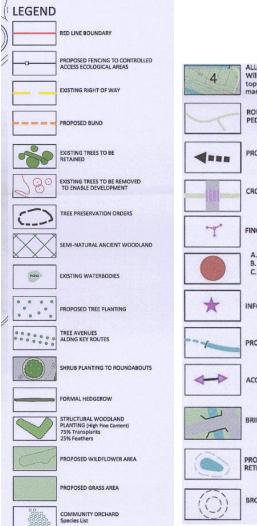


Slide No 10 ALLOTMENTS Will start with 450mm depth topsoil and fed with green manure ROUTES FOR CYCLISTS AND PEDESTRIANS PROPOSED PEDESTRIAN AND CYCLIST ACCESS CROSSING POINT FINGERPOSTS A. LAP - Local Area for Play B. LEAP(L) - Local Equipped Area for Play C. NEAP(N) - Neighbourhood Equipped Area for Play INFORMATION BOARDS **PROPOSED SWALES / CULVERTS** ACCESS INTO REFFLEY WOODS BRIDGES/CULVERTED ROUTES PROPOSED BALANCING PONDS/DRY



BRONZE AGE BARROW





Slide No 11 ALLOTMENTS Will start with 450mm depth topsoil and fed with green manure ROUTES FOR CYCLISTS AND PEDESTRIANS PROPOSED PEDESTRIAN AND CYCLIST ACCESS CROSSING POINT FINGERPOSTS A. LAP - Local Area for Play B. LEAP(L) - Local Equipped Area for Play C. NEAP(N) - Neighbourhood Equipped Area for Play INFORMATION BOARDS **PROPOSED SWALES / CULVERTS** ACCESS INTO REFFLEY WOODS





PROPOSED BALANCING PONDS/DRY **RETENTION BASINS**

BRONZE AGE BARROW

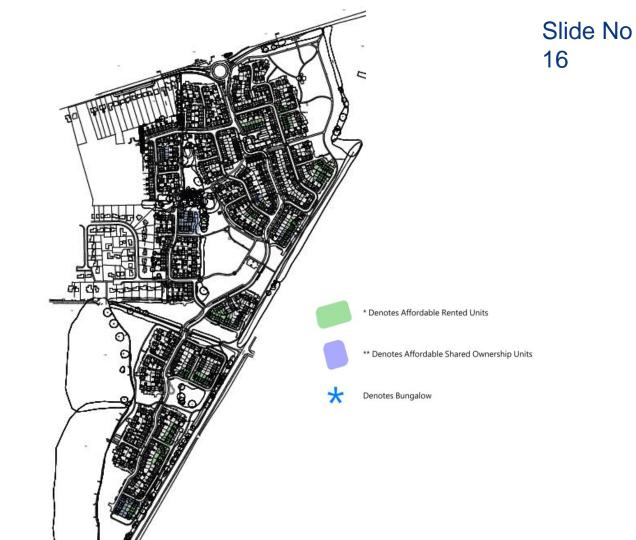














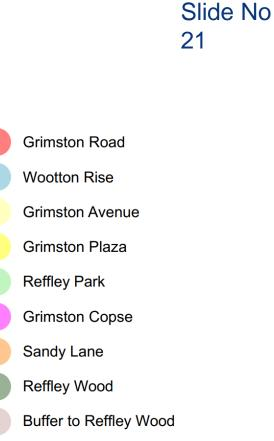










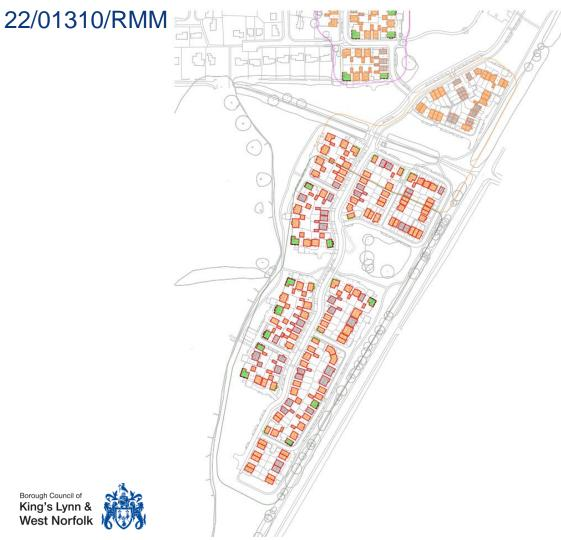






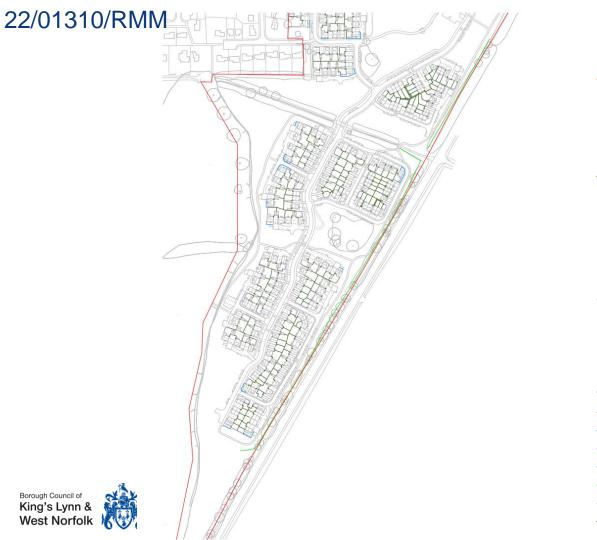
Slide No 22 **Materials Key** Red pantile Red flat tile Grey flat tile Red multi brick Solid red brick Gault brick Orange brick Carrstone elevation Render elevation first floor elevation

∟ 」 Black HardiePlank first floor elevation

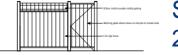


Materials Key						
	Red pantile					
	Red flat tile					
	Grey flat tile					
	Red multi brick					
	Solid red brick					
	Gault brick					
	Orange brick					
Г : L .	Carrstone elevation					
Г : L .	Render elevation first floor elevation					
L.	Black HardiePlank first floor elevation					



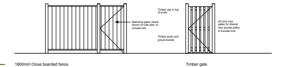



Boundary Treatment Key



Slide No 25

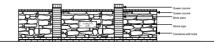
1500mm high close boarded fence with 300mm trellis top to overlook parking





1800mm Brick wall

Timber gate



1200mm Carrstone and brick wall entrance feature

1100mm Low brick wall with metal railing

1050mm Low brick wall to match brickwork of house

900mm Estate railing

2000mm Close Boarded Fence

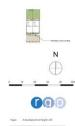
2100mm Close Boarded Fence (as per acoustic report)





A Updated to latest layour	203123	URU GOW	
# Updated in latest leavest		LEU .ER	
 The effecting the footpoint accessed. 	21.05.33	CAN GDNORE	Clida
D Parlong steer and back to lask detaining thereing an animated as services including pitts 13.6 (3) missioned from tensor of piers 338 (39.4 504-38) changed tomatter write. Parlociptionays and tensor updated to revised landom date.		CKW CONSTA	Olide
 Box 118 changed to detect unit. Rots 63-46 parking amended. Minor graphical changer. 		CRW ATTERNA	No 27
Elizating tree enclosed in trans at pain 450. Foregoin amended between pilots 25 6, 250, between pilots 25 6 MARP and/the week of pilot 450 to solutio impact on empilot trans.	6		
 Windrick annualments to cycl modes to highweyt comments. 			
 Purifier amendments to cycle koutes. 	23.08.25	CAN CONSTR	


No 27



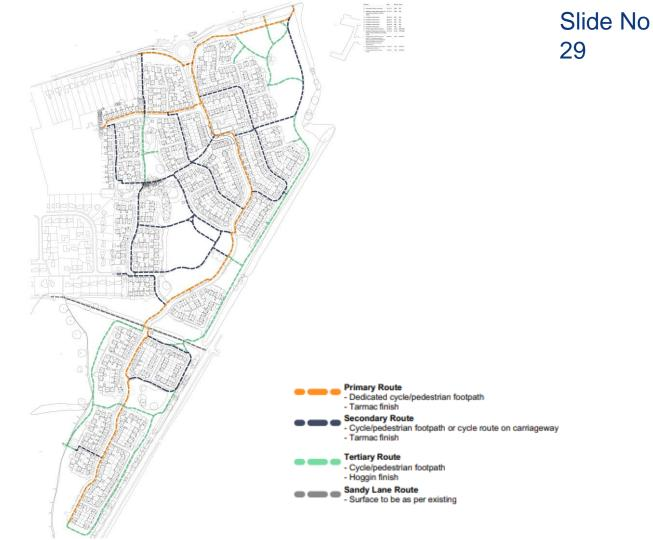
100-831/039 H







mm: Remain 0m: Statutions main Statutions





Slide No 30

Grimston Road Character Area

FRONT ELEVATION	SIDE ELEVATION	FRONT ELEVATION	FONT ELEVATION	



Grimston Road Character Area



West Norfolk

Wootton Rise Character Area

Slide No

32



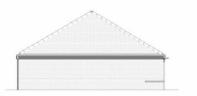


Wootton Rise Character Area



FRONT ELEVATION

REAR ELEVATION







П

П





Slide No

33

FRONT ELEVATION

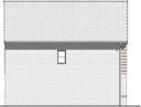
SIDE ELEVATION





Grimston Avenue Character Area





22/01310/RMM

REAR ELEVATION





SIDE ELEVATION





FRONT ELEVATION









Grimston Avenue Character Area

Slide No

35



Borough Council of King's Lynn & West Norfolk

Slide No 36

Grimston Plaza Character Area



FRONT ELEVATION

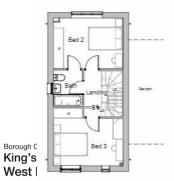
REAR ELEVATION



FRONT ELEVATION

SIDE ELEVATION







Slide No 37

Grimston Plaza Character Area

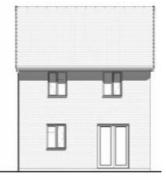




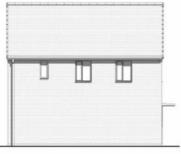
FRONT ELEVATION

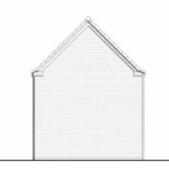


FRONT ELEVATION



REAR ELEVATION

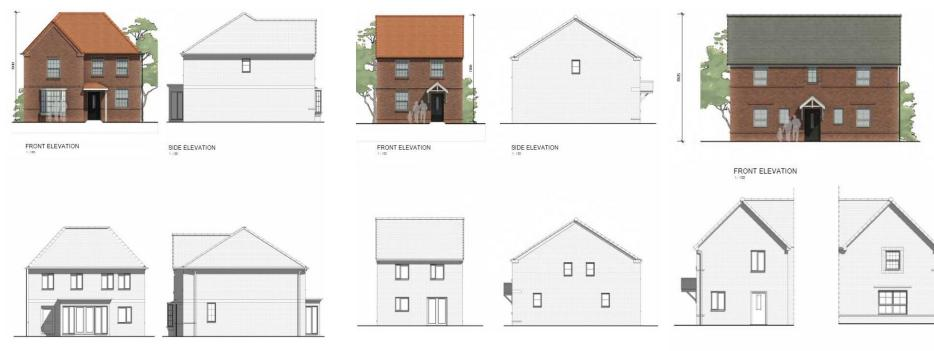






Slide No 38

Grimston Copse Character Area



Borough Council of King's Lynn & West Norfolk SIDE ELEVATION

REAR ELEVATION

Slide No 39

Grimston Copse Character Area





Reffley Park Character Area

Slide No

40



Borough Council of King's Lynn & West Norfolk

Slide No 41

Reffley Park Character Area





FRONT ELEVATION



SIDE ELEVATION









Borough Council of King's Lynn & West Norfolk

Slide No 42

Reffley Park Character Area

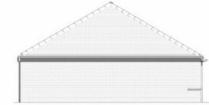




Ε

REAR ELEVATION







Slide No 43

Sandy Lane Character Area



FRONT ELEVATION





FRONT ELEVATION



FRONT ELEVATION



REAR ELEVATION











Sandy Lane Character Area



FRONT ELEVATION



REAR ELEVATION



FRONT ELEVATION



44

Slide No

SIDE ELEVATION









SIDE ELEVATION

VVV

SIDE ELEVATION

REAR ELEVATION

FRONT ELEVATION

Borough King'

West

Slide No 45

Sandy Lane Character Area





REAR ELEVATION



FRONT ELEVATION



REAR ELEVATION





Slide No 46

Reffley Wood Character Area



RONT ELEVATION





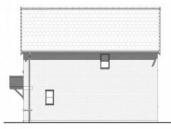
FRONT ELEVATION



REAR ELEVATION



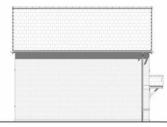
FRONT ELEVATION













REAR ELEVATION

Slide No 47

Reffley Wood Character Area



FRONT ELEVATION

SIDE ELEVATION



FRONT ELEVATION











Slide No 48

Reffley Wood Character Area



FRONT ELEVATION

SIDE ELEVATION



FRONT ELEVATION

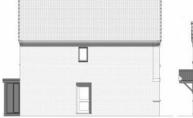


RONT ELEVATION















Reffley Wood Character Area







11240

FRONT ELEVATION



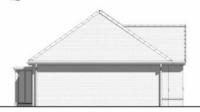
49

Slide No

REAR ELEVATION



SIDE ELEVATION



FRONT ELEVATION

SIDE ELEVATION







GROUND FLOOR PLAN



Ar Bennard Barrow Ar Barro 50

Plots: 106 (AS)

Front door to be painted black in line with David Wilson standard doortypes.

All detached garage door colours to match front door colour. All integral garage door colours to match front door colour. All Sofftis, faciais and barge boards to be white. All windows to be white UPVC and top hung.



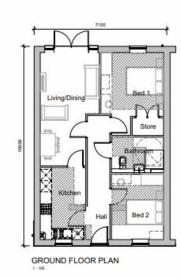
Properti	Knights Hill, Kinge Lynn
theme	Plansing
Ciant	SDW
Dest title	Wastion Rise - Midhurst
Late	1:100@A3
Date	25,401,2023
Dates	WDW
Chesterii	181
No.	100831-RGP-23-ZZ-HPAV1-A- 0321
LEC 478 - 1 74 Miletta 10 9 STIDA 204 Miletta 204	Hausen 31 Permana Raud West, Lawardan 1918 Dia Latti, P. (218 John 1991) 1999 - Status Mark, Status Markan 1997 - Status Markan, Status Markan, Status Markan 1997 - Status Markan, Status Markan, Status Markan, Status 1997 - Status Markan, Status Markan, Status Markan, Status 1997 - Status Markan, Status Markan, Status Markan, Status Markan, Status 1997 - Status Markan, Status Markan, Status Markan, Status Markan, Status 1997 - Status Markan, Status Markan 1997 (Status Markan,



West Norfol





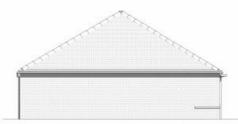




FRONT ELEVATION



REAR ELEVATION



SIDE ELEVATION

Front door to be painted Anthractie Grey RAL 7016 or similar approved. All detached garage door colours to match front door colour. All integral

Plots: 124 (AS), 125 (AS), 126 (OPP)

match triont door colour. All integral garage door colours to match front door colour. All Soffits, facias and barge boards to be white. All windows to be white UPVC and top hung.

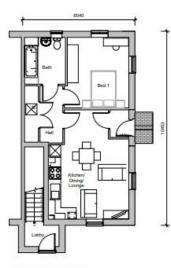


Propert Knights Hill, Kings Lynn Planing **United** Det 1 80W Unertitle Wootton Rise - Thetford liste 1:100 @ A1 25,40,/2023 Date: Deen WRW-Dested LBU 100831-RGP-23-ZZ-HPAV1-A-0320 Westerland Places, 71 Print res. Read West, Lettersler, 128 UTS - 7 UTA Distances - Follow 200 Matter 74 Michi Bowe, Lensley, WIT 2021 - 7420 UT7 2007 75210 201 MIC - up on dist - despetifying process

Borough Council of King's Lynn & West Norfolk

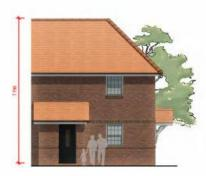


FIRST FLOOR PLAN





GROUND FLOOR PLAN



FRONT ELEVATION



REAR ELEVATION



SIDE ELEVATION



Plots:	447	ASI.	448	(AS)

Front door to be painted black in line with David Wilson standard doortypes.

All detached garage door colours to match front door colour. All integral garage door colours to match front door colour. All Soffix, facias and barge boards to be white. All windows to be white UPVC and top hung.



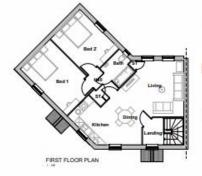
-	Knights Hill, Kings Lynn
-	Plansing
4	NDW .
aat tide	Rettley Wood - Type 58/59
æ.:	1-100@A3
÷	16/05/2002
	KTB .
nini	LBU
	100831-RGP-22-22-HPAV1-A- 0634

Waterboo Hussen, 71.7 Venezas Russi Werk, Leisenain List KY, Y. E. La 2014 1990 - FELS 2014 1991 N Merks Benez, Lenders, WLY 70.000, 71203 1937 2014 FELS 2014 1927 - Hyp on air Schrögerförg press Artificker State State State State State State State State Partner, Nachang in Kongelphilter State State State State Partner, Nachang in Kongelphilter State State State State Partner, Nachang in Kongelphilter State State State State Partner, State State State State State State State State Partner, State State State State State State State State State Partner, State State

-

1.0

-	2	thate-	Check	David		1.1	_	NI.
	Side Window added and Roaf scape seviced to-match die plas.	18,05,01	389	M	S	IC	Э	No
	Plot numbers changed	11,08/38	JIE.	8.88				
¢	Ridge Height dimensions added	20,008/28	158	1.00	E (2		
b	Sheet Marrie changed to Westion	27,88,23	JIE	6.06	53	5		





FRONT ELEVATION



SIDE ELEVATION





REAR ELEVATION



SIDE ELEVATION





Knights Hill, Kings Lynn	
Planning	
BOW	
Reffley Wood - Weston	
1:100@A2	
09/02/23	
WIW	
180	
	Retring 85W Reffley Wood - Weston 1 : 100 @A2 08/02/23 WtW

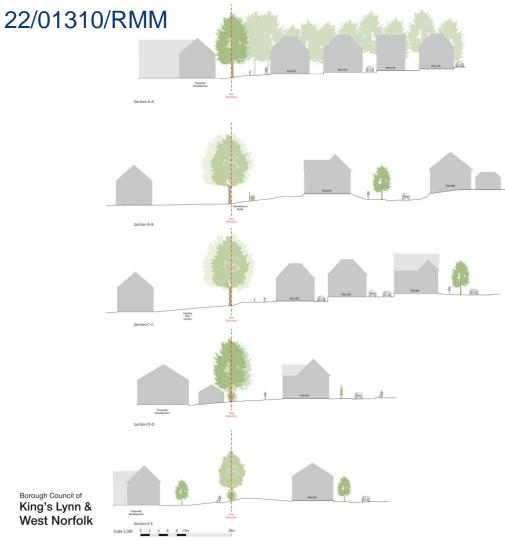
MI 100831-RGP-23-ZZ-HPAV1-A- 0649 D

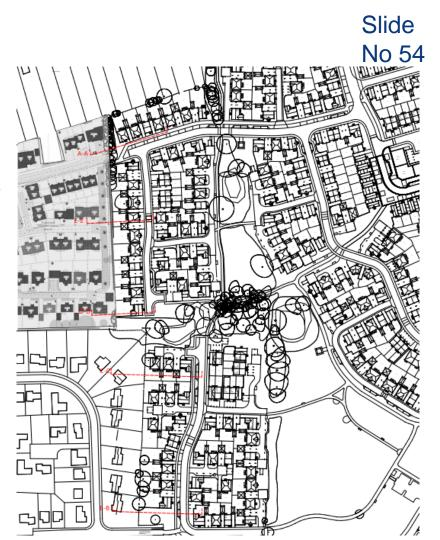
Waterlass Human TJ, Historian Humil Wesk Latersians, 122 478, 7 3224 204 5050 74 Wesk Street, Lamoton, WTT 8252, 7 526 5237 2007 7 52:58 204 5852, https://doi.org/10.0016/j.jcp.min.uk

gl. Research Arte melanities para, Revenues of the descent for encodering persons Sectore in a research of the international set of the langest based of the Parameter Descent of the argument of the set of the sectore and the Sectore and the secmentation of the sectore and the sectore and the sectore of the Sectore and the memory of the sectore and the sectore and the sectore of the Sectore and the memory of the sectore and the sectore and the sectore of the Sectore and the memory of the sectore and the sectore and the sectore of the Sectore and the sectore and the memory of the sectore and the sectore and the sectore and the sectore and the memory of the sectore and the se

GROUND FLOOR PLAN

Borough Council of King's Lynn West Norfo







Slide

No 55



View from Grimston Road looking west





Slide No 57



Slide No 58











Slide

No 60

Borough Council of King's Lynn & West Norfolk



Borough Council of King's Lynn & West Norfolk

Dwellings on Grimston Road Layby

-





Slide No 63

Borough Council of King's Lynn & West Norfolk

Dwellings on Grimston Road Layby

Π



Slide No 64

40

Dwellings on Grimston Road Layby





Dwellings on Ullswater Avenue – Site is behind dwellings

Slide No 66

Dwellings on opposite side of Ullswater Avenue



Slide No 67

Borough Council of King's Lynn & West Norfolk Dwellings on Ullswater Avenue – Site is behind dwellings

101

IN STR

加强素素

清晰而白








Dwellings on Ullswater Avenue looking west towards footpath connection with Sandy Lane



Borough Council of King's Lynn & West Norfolk





Slide No 72



Borough Council of King's Lynn & West Norfolk





Ecological mitigation zone to the north of Sandy Lane – dwelling on Ullswater Avenue can be seen



Borough Council of King's Lynn & West Norfolk View from northwest corner of site towards Knights Hill









View from approximate position of roundabout towards dwellings on Grimston Road





View from approximate position of roundabout towards dwellings on Grimston Road





Slide No 80



View from approximate position of roundabout looking south



View from approximate position of roundabout looking east

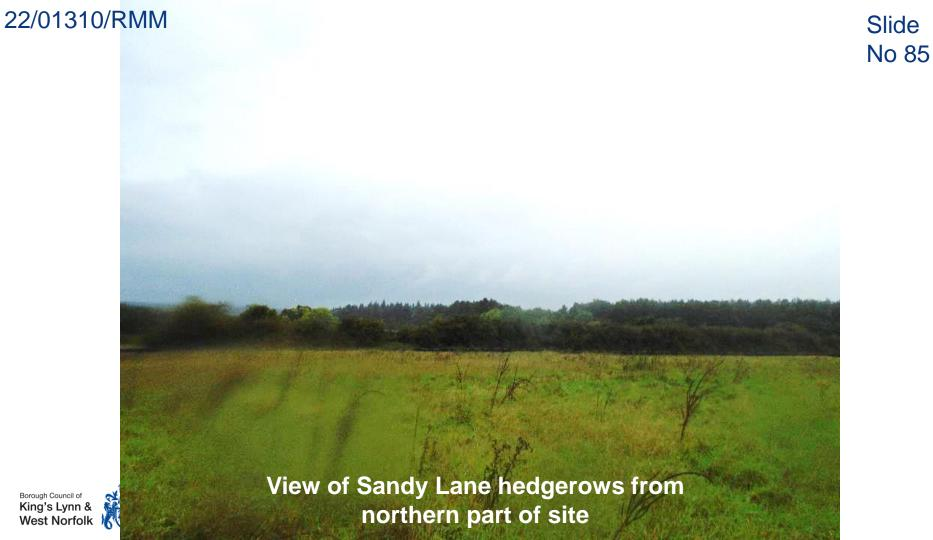
Slide No 82



View from mid-centre of northern part of site facing northeast - Knights Hill can be seen



Borough Council of King's Lynn & West Norfolk View from mid-centre of northern part of site facing south - tree belt adjacent to Ullswater Avenue







View of Sandy Lane hedgerows facing west – Reffley Woods can be seen



Slide

No 87

Borough Council of King's Lynn & West Norfolk





View from Sandy Lane southeast into southern part of the site



Slide No 90



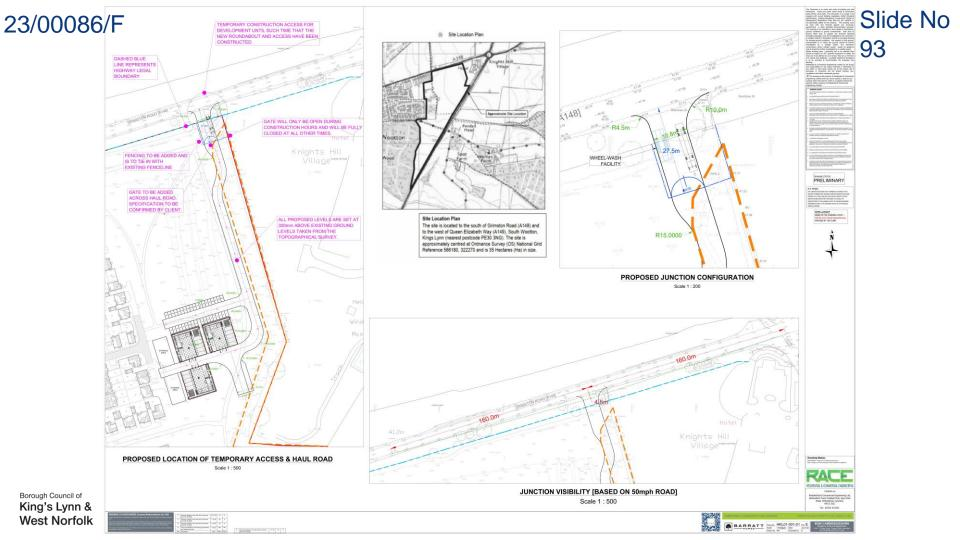
View from Sandy Lane southwest into southern part of the site



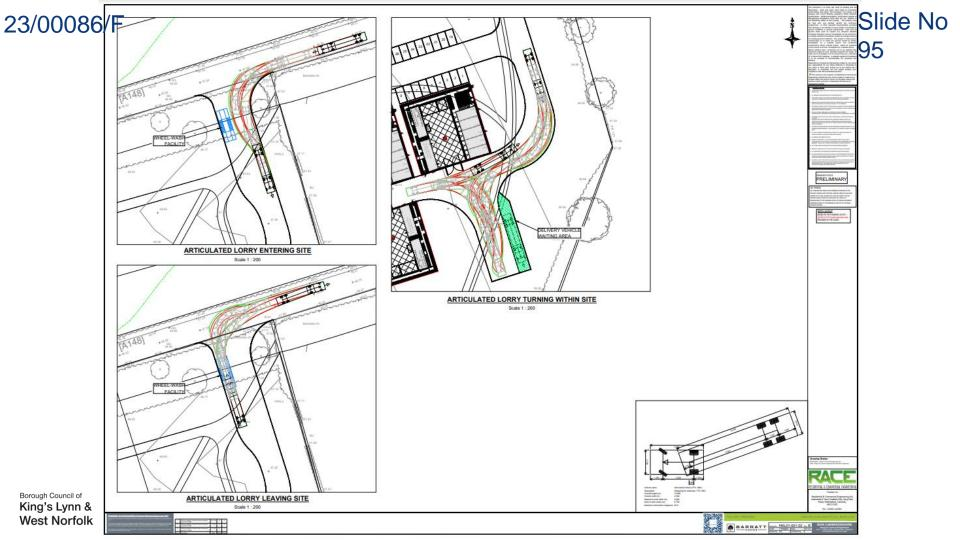




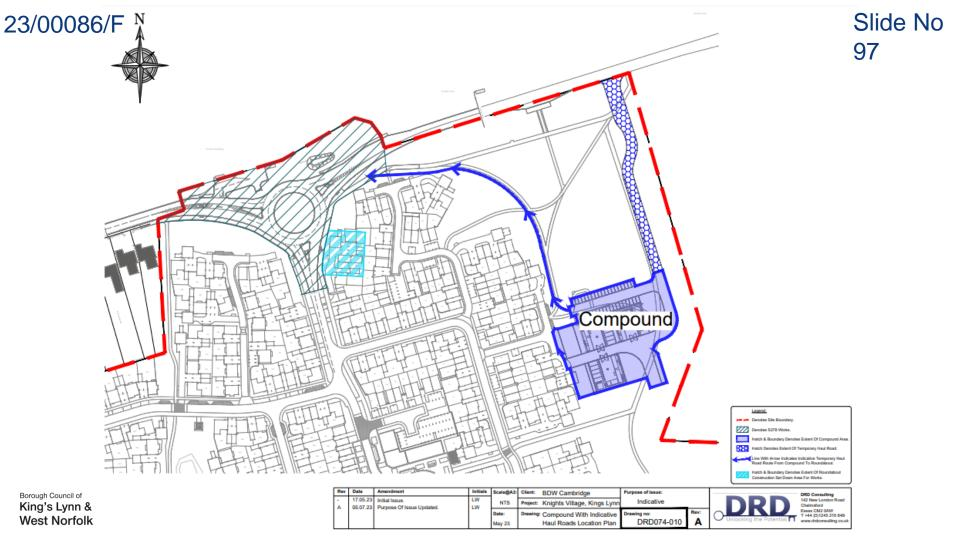
Slide No 92















Slide No 100



View beyond access looking west along Grimston Road



















Slide No 108

Borough Council of King's Lynn & West Norfolk Internal site looking south





Internal site looking north/west

100 - 0 0 0 0 V



23/00086/F

Slide No 111



Internal site looking north/west



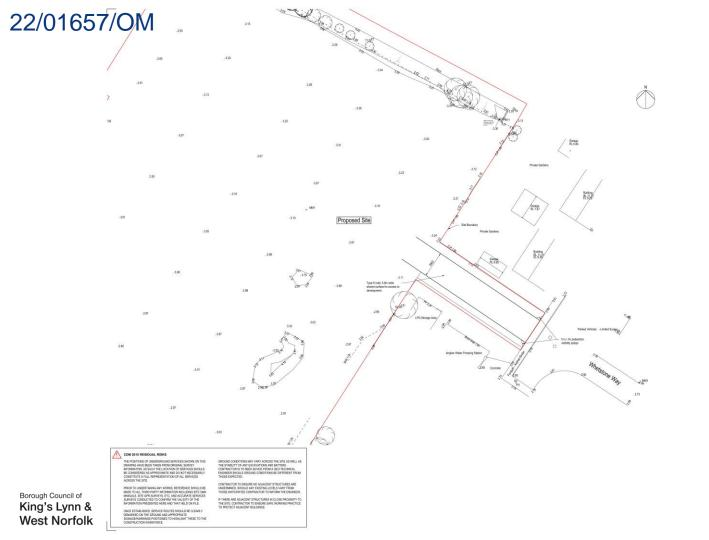
Slide No 113

KEY SITE LOCATION [1.0HA] PROPOSED AREA FOR RESIDENTIAL DEVELOPMENT (UP TO 26 DWELLINGS) PUBLIC OPEN SPACE [0.2HA] (INCLUDING ATTENUATION BASIN AND EXISTING DRAINAGE DITCHES)

WHETSTONE WAY, OUTWELL - ILLUSTRATIVE LAYOUT Pegasus

Borough Council of King's Lynn & West Norfolk

PLANNING I DESIGN I ENVIRONMENT I ECONOMICS I HERITAGE I WWW.PEGASUSGROUP.CO.UK I TEAM/DRAWN BY ES/AB I APPROVED BY P.M. SL. I DATE 14/12/22 I SCALE 1500 0 AT I DRWG. P21-1102_0F SHEET NO.__ REV. C I CLIENT. CROSS KEY HOMES





ROPOSEI	DACCESS		
1145	SMCE ZZ	ZZ Di	
p PSS	fee 17.05.2022	1:200	AI
STIR			S2 RD



Slide No 116

View towards rear of site from access point to the field

EBRedes far un



Slide No 117

View along side/NE boundary of site from access to the field





23/00384/F



23/00384/F



King's Lynn & West Norfolk

Borough Council of





estate's central road- Branodunum













Slide No 128



129

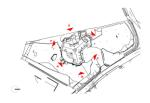


























Borough Council of King's Lynn & West Norfolk



DO NOT SCALE FROM THIS DRAWING AND CHECK ALL DIMENSIONS ON SITE THIS DRAWING IS TO BE READ IN CONJUNCTION WITH ALL OTHER RELEVANT INFORMATION FROM OTHER CONSULTANTS

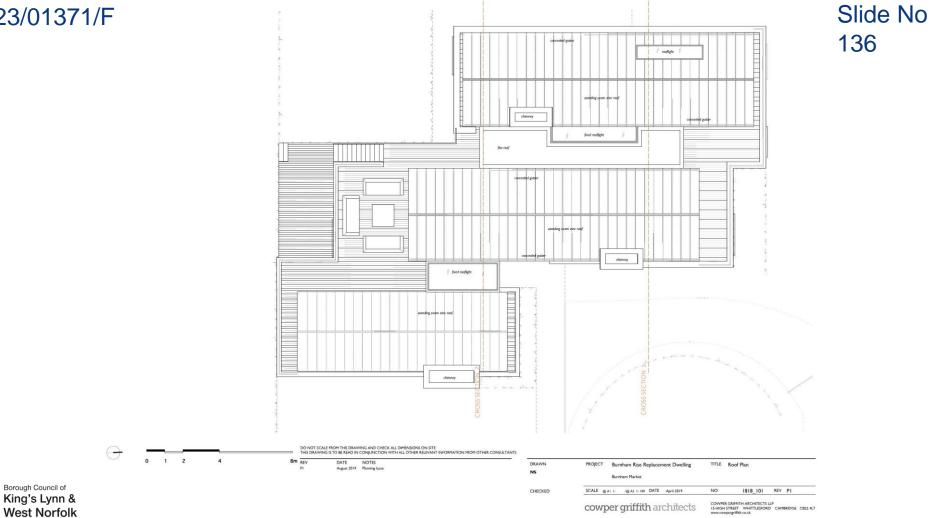


REV	DATE	NOTES	
P1	August 2019	Planning Issue	
P2	Sept 2020	Variation of conditions	
P3	Mar 2022	Non-material amendment: window added	
P4	August 2022	Minor amendment: window added	
P5	Nov 2022	Angled fins added to proposed window	
P6	Nov 2022	Position of proposed window corrected	
P7	Dec 2022	Proposed additional window omitted	
P8	July 2023	Proposed additional window with privacy slats	

DRAWN	PROJECT	Burnham Rise Replacement Dwelling	TITLE	West Elevation		
NS	Burnham Market					
CHECKED	SCALE @A	11 1: /@A3 1:100 DATE April 2019	NO	1818_112	REV P8	
	cowper griffith architects		COWPER GRIFFITH ARCHITECTS LLP 15 HIGH STREET WHITTLESFORD CAMBRIDGE www.cowpergriffith.co.uk			

Slide No

135












Slide No 140









Speaker Piers Harris



Slide No 145



Burnham Market

CHECKED

SCALE GAI & /GAS E IN DATE April 2019

1818_112 REV PI COMPER GRITTH ARCHITECTS LLP IS HIGH STREET WHITTLEFORD CAMERIDGE CE22 4.T

cowper griffith architects






Borough Council of King's Lynn & West Norfolk










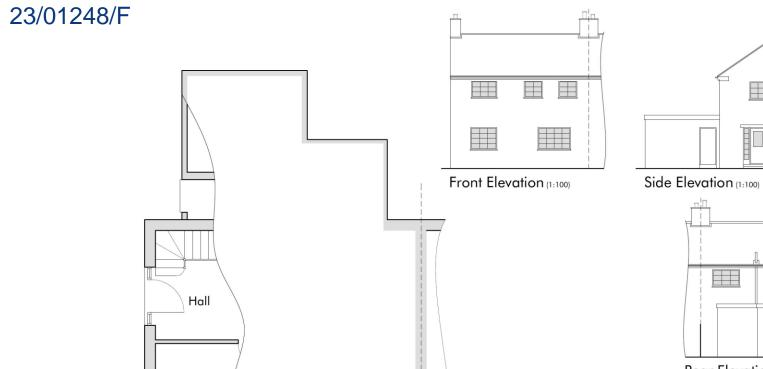












Rear Elevation (1:100)		
WAITE ARCHITECTS		
is drawing is subject to emplification from further construction information. Any discorponcy found on drawin und conditions & structural requirements after site investigation by others. No dimensions or sizes to be scal This drawing is copyright & must not be copied	ed from this drawing. All sizes or dimensia	
Proposed dwelling at 1 Newlands	Paper Size: A3	PLANNING
Avenue, King's Lynn	Drawn: DIPW	3/341/1
Existing Plans & Elevations	Date: Apr. '21	3/341/1

(01553) 772656

info@wwaltd.co.uk

www.wwaltd.co.uk

Slide No

152

Borough Council of King's Lynn & West Norfolk Ground Floor (1:50)

Lounge





Slide No 154

Borough Council of King's Lynn & West Norfolk







Slide No 157

F View off opposite side of Newlands Avenue





Slide No 158

Borough Council of King's Lynn & West Norfolk View of neighbouring properties on St Edmundsbury Rd 0 0









Slide No 162

Borough Council of King's Lynn & West Norfolk View from rear garden looking north



Slide No 164

View from rear garden looking northeast













Borough Council of King's Lynn & West Norfolk View from rear garden looking southwest towards neighbouring property on St Eds Road

End of Presentation

